GIS MAPPING OF 7 MAJOR US CITIES, 1830-1930

Historical Urban Ecological (HUE) data set

Overview

- Baltimore, Boston, Brooklyn, Chicago, Cincinnati, New York, Philadelphia
- 1830-1930
- Components
 - Street Centerlines
 - Ward Boundary Histories
 - Ward level tabular data
 - Sewer & Water Infrastructure
 - Geocoded soldier residences



Motivation

- Urban health environment
- Context for UA Data
- Previous Data was limited

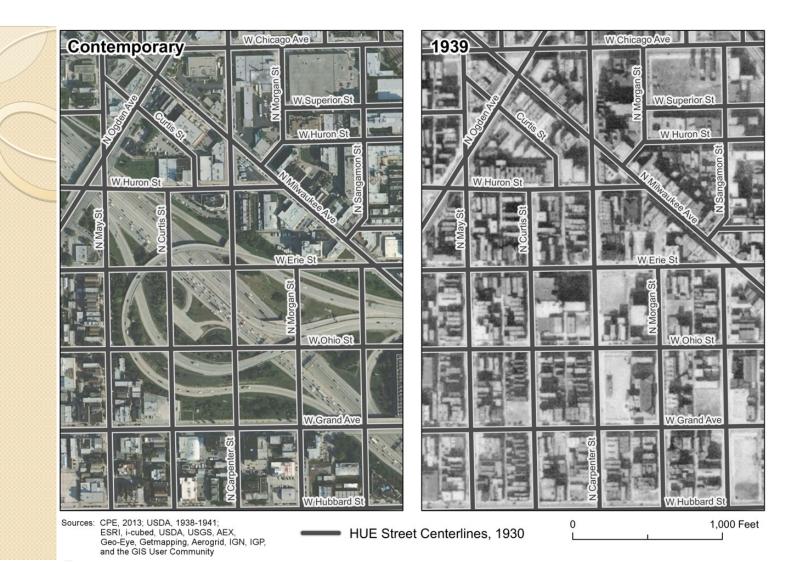
Previous Projects

- National Scale, large geographies:
 - NHGIS (Fitch and Ruggles 2003)
 - Great Britain Historical GIS Project (Gregory et al. 2002)
 - Belgium HGIS (De Moor and Wiedemann 2001)
- Urban, single year:
 - Urban Transition Project, 1880 (Logan et al. 2011)
- Urban, single city:
 - London, ON (Gilliland and Lafreniere, ongoing)
 - Montreal (Gilliland, Olson and Gauvreau 2011)
 - Alexandria, VA (DeBats and Lethbridge 2005)



Street Centerlines

- Circa 1930
- Very different from present day
- Changes from 1830-1930 mostly additive
- Single map source
- Built from scratch or Census 2007 TIGER/Line files
- Checked against USGS National Map orthoimagery and TIGERLINE files (15 foot tolerance) and Sanborn fire insurance maps







Street Centerlines

- Circa 1930
- Very different from present day
- Changes from 1830-1930 mostly additive
- Checked against USGS National Map orthoimagery and TIGER/Line files (15 foot tolerance) and Sanborn fire insurance maps



Ward Boundary Histories

- Redivision and annexing
- Text descriptions and Maps
- Built using our street centerline files
- Idiosyncratic patterns
 - Manhattan doesn't change after 1854
 - Boston and Baltimore CBD wards changed boundaries

Philadelphia Wards 1855-1860





Philadelphia Wards 1861-1863





Philadelphia Wards | 864





Philadelphia Wards 1865



Philadelphia Wards | 866





Philadelphia Wards | 867



Philadelphia Wards 1871-1874

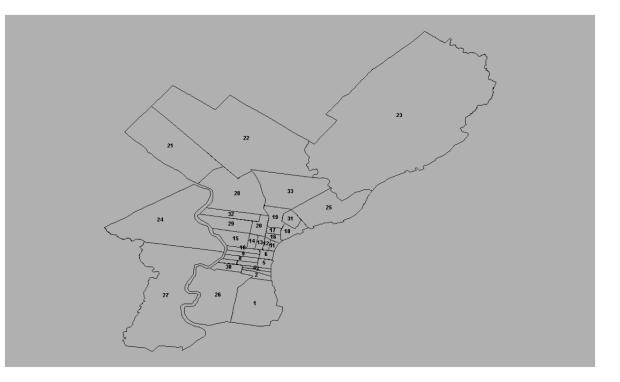


Philadelphia Wards | 875- | 887



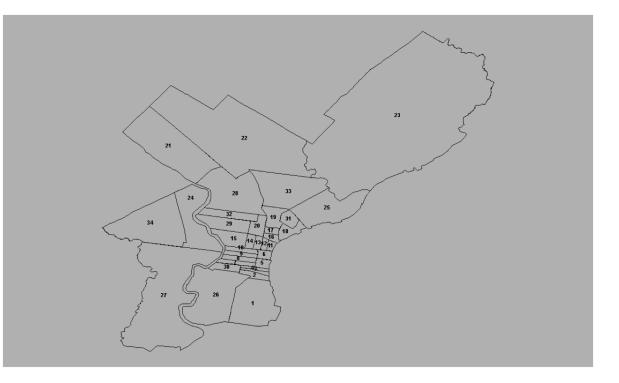


Philadelphia Wards | 888





Philadelphia Wards | 889



Philadelphia Wards | 890- | 89 |



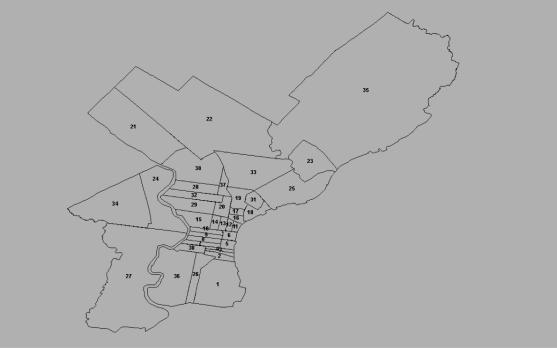


Philadelphia Wards | 892- | 895



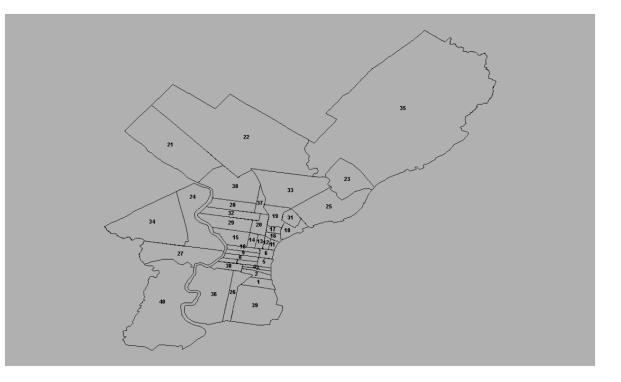
Philadelphia

Philadelphia Wards | 896- | 897





Philadelphia Wards | 898



Philadelphia Wards 1899-1900





Philadelphia Wards | 90 | - | 904





Philadelphia Wards I 905





Philadelphia Wards I 906

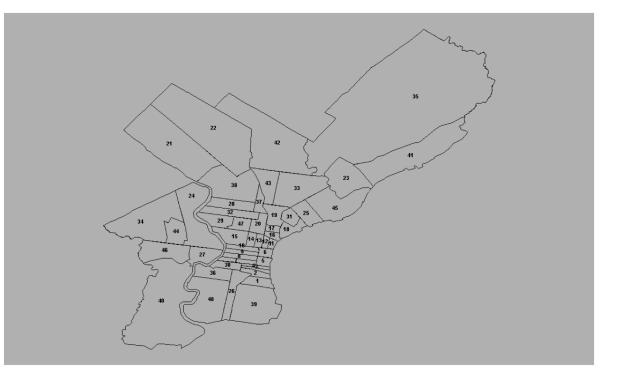


Philadelphia Wards | 907- | 9 | 3



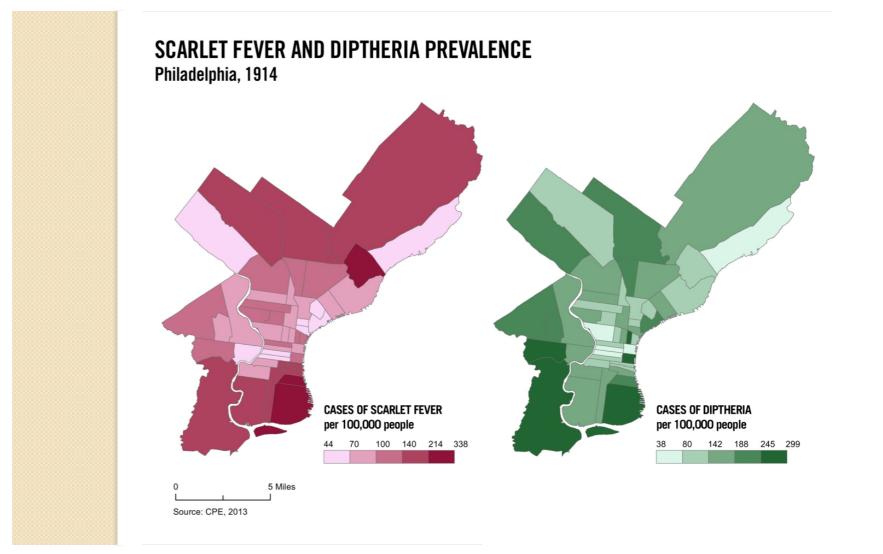


Philadelphia Wards | 9 | 4- | 93 |



Tabular Ward-level Data

- Categories
 - Crime
 - Disease
 - Municipal
 - Property
 - Vital Statistics
- Data becomes more available over time
- Currently available as Excel spreadsheets with lookup by variable, city, and year





Sewer & Water Infrastructure

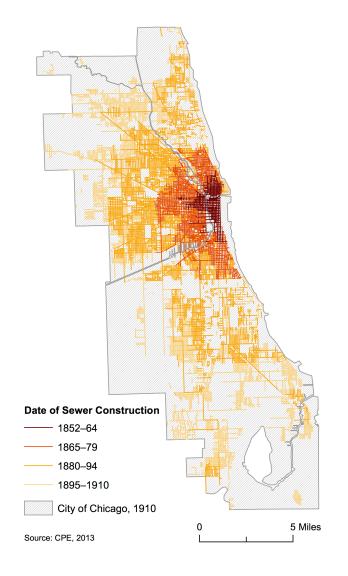
- To the street segment level
- Sourced from annual reports with tables or written descriptions about sewer and water construction
- Overlaid over street centerline files

Sewer Source Document

STREET.	BETWEEN.	CONTRACTOR.	LENGTH IN FEET.	INTERIOR DIAMETER IN INCHES.	PRICE PER LINEAL FOOT.	NO. OF BASINS.
Fourth avenue	Fifty-ninth street and 100 feet north of Sixty-ninth street, with curved branches on the westerly side for lateral sewers.	Cunningham &		15 do	\$6 70	10
Allen street	Stanton and Houston streets Eighth avenue and Greenwich av	J. Duffy, Jr P. Gibney	482 513	12 do		
Forty-ninth street	Eighth and Ninth avenues	M. Treacy	710	15 do	5 00	. 1
Fifty-third street One Hundred and	Second and First avenues	do				1
Twenty-eighth st., West street	Third and Fourth avenues Horatio and Gansevoort streets	John Duffy, Jr	194		. 3 40	
Fifty-sixth street Eleventh avenue	Eighth and Eleventh avenues Fifty-sixth and Fifty-ninth streets	M. Treacy	797 1035 1565	48 by 32 ell 18 inches cir 15 do	6 0	D
Ninth avenue	One Hundred and Twenty-fifth and One Hundred and Twenty-sixth sts.	J. Cunningham		30 do		3
	Third and Fourth avenues	M. Treaoy	39	15 do 12 do	2 4 0	0
Thirty-ninth street,	Second avenue and crown between Second and First avenues	M. Gavin		15 do 12 do	7 9	0
Iwentieth street	Northeast corner of Worth street Southwest corner of Irving place	J. Everard				. 1
	Southwest corner On and near from Hoboken street to Hammond street	ALC: NO. OF STREET, ST.				27
	Total	and the second second	39.025		.1	108

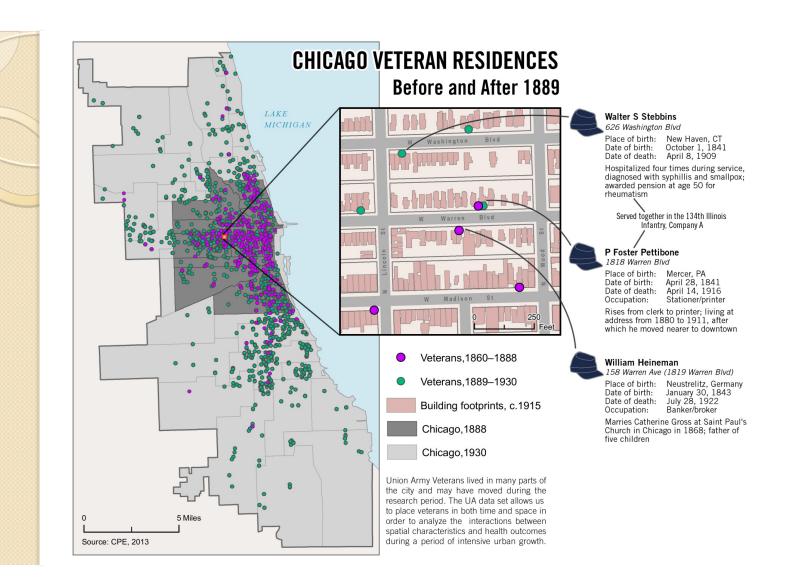


Chicago Sewer 1852-1910

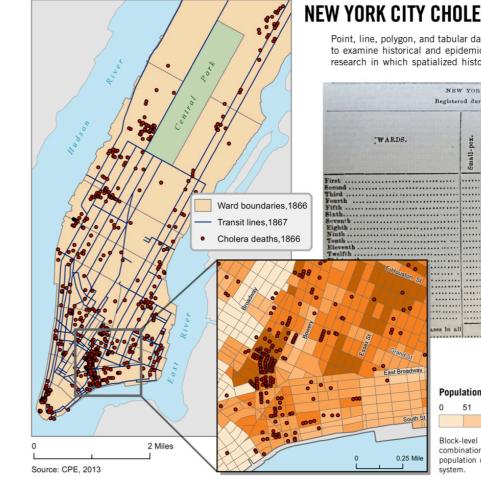


Geocoding

- Any address level location for soldiers in target cities
 - Census
 - Pension
 - Surgeon's Certificates
- Urban sample of Union Army soldiers
 - Baltimore 1,411 soldiers
 - Boston 1,689 soldiers
 - Chicago 1,606 soldiers
 - New York + Brooklyn 5,016 soldiers
 - Philadelphia 2,949 soldiers
- Any address level data can be geocoded using our street centerline files and sources








NEW YORK CITY CHOLERA OUTBREAK of 1866

Point, line, polygon, and tabular data can be used individually or in concert to examine historical and epidemiological events. HUE GIS files support research in which spatialized historical data at many scales are required.



combination of historical density maps and ward-level population data available through the HUE extraction



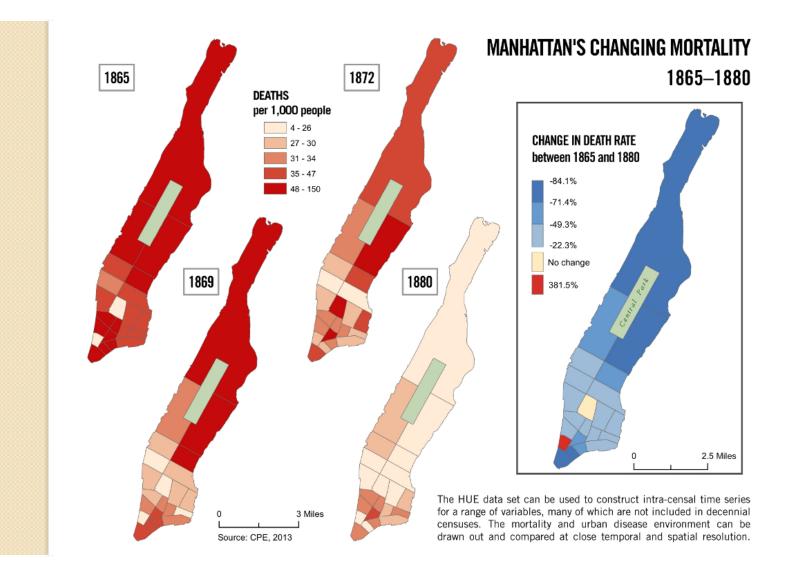
Things to keep in mind

- Uses GIS Data
- Data can't answer every question you want
- Each city's data is idiosyncratic



Opportunities

- Interactions within HUE
 - Time series
 - Interactions between variables
- Interactions with UA Data
- Interactions with outside data
 - Geocoded data
 - Census linked samples



Current Use

- Carlos Villarreal Long-run Impacts of Urban Growth
- Allison Shertzer Immigration and Cities
- Hong, Cain, Villarreal Intra-Urban Mortality
- Trevor O'Grady Spatial Institutions in Urban Economies

THANK YOU FOR YOUR TIME!